# **List of Historic Sites**

The following sites have historical significance in the Denmark district, but as there is little or no physical evidence of the places, they have been recorded on this "sites only" list. This list is dynamic and can be added to at any time.

Name of Site
Barnesby's Lower Garage facade (curved wall)
Buckley's Bridge (East River Bridge)
Curved Bridge opposite Hotel
Denmark Agricultural Research Station
Diving board and boatshed at the mouth of the river
Flying Fox
Frank Read's House
Gospel Hall - Somerset Hill
Hamilton House
Holiday Huts at Ocean Beach
Horse rails behind the Co-op
Lake View Dairy
Lonely Graves
McLeans Mill
Millars Mills and Tramways
Old Growth Forest
Old Power Station
Old Workshop in Community Park
Railway Sidings on Albany to Nornalup railway system
Showgrounds at Quarrum
Tudor Cottage (Wilson Inlet)
Whittaker's Mill

Barnesby's Lower Garage Facade: (curved walls) - corner of Mt Shadforth Road and Strickland Street












The Curved Bridge: opposite Hotel







**Denmark Agricultural Research Station**: Denmark Hospital Site and Kwoorabup Community Park







**Diving Board and Boatshed:** at the mouth of the Denmark River











**Gospel Hall:** Somerset Hill – corner of McLeod Road and Scotsdale Road








Railway Sidings: on the Albany to Nornalup Railway line











Millar's Mills and Tramways: Townmill – Located in the area of Strickland Street, South Coast Highway, Horsley Road and North Street












Millar's Siding: Rudgyard (curved walls) - corner of Mt Shadforth Road and Strickland Street






**The Old Power Station**: at the back and Shire office at the front, Horsley Road, approximately where the fire station is as at 2010.



The Aggi Track



Whittaker's Mill: located off Ocean beach Road diagonally opposite Blackburn Street.

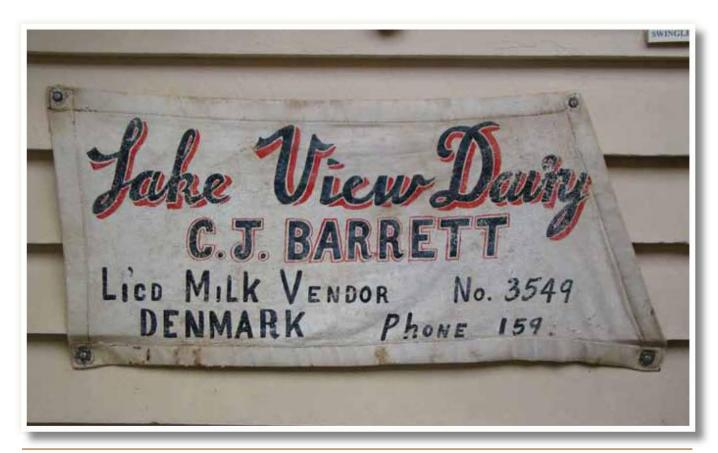




Lake View Dairy: located off Barrett Heights



The remains of Lakeview Dairy



**Old Workshop**: at Community Park





Holiday Huts: at Ocean Beach






Ricketts: shop and cottages hidden left




The Williams House: on Scotsdale Road






### Frank Read's House





### McLean's Mill





# **Heritage Listing Information**

Several lists of heritage properties or sites have been used to create this document. The explanations below outline the criteria attached to each of these lists.

Where a property or site has been registered, the appropriate coloured box contains the registration number along with other site information.

#### **Local Government Inventories**

A local government inventory (previously referred to as a municipal inventory) is a list of places of local heritage significance established by a local government. No protection is afforded to places listed on this type of inventory unless the list is linked to a town planning scheme.

Local government heritage inventories can assist local governments to:

- provide a cultural and historic record of the local district
- determine local government conservation policies
- provide information about local heritage that may be required under a town planning scheme for that district.

# **State Register of Heritage Places**

The Heritage Council of Western Australia maintains the State Register under the Heritage of Western Australia Act 1990 to protect and recognise places of cultural heritage significance within our State. The register includes buildings, structures, gardens, cemeteries, landscapes, archaeological sites and more. Entry is assessed on aesthetic, historic, scientific and social values, rarity and representativeness.

Owners of places on the State Register are eligible for grants and incentives. After the Heritage Council carries out a thorough assessment of the heritage place, the ultimate decision to list a place rests with the Minister for Heritage. Several lists of heritage properties or sites have been used to create this document. The explanations below outline the criteria attached to each of these lists.

## **Department of Aboriginal Affairs**

The Aboriginal Heritage Act 1972 (the Act):

- defines the meaning of "Aboriginal site" in Section 4 of the Act
- protects all Aboriginal sites whether or not they are recorded on the Register of Aboriginal Sites or otherwise known to the Registrar of Aboriginal Sites, Department of Aboriginal Affairs or the Aboriginal Cultural Material Committee.
- provides for "offences relating to Aboriginal sites" in Section 17.

An Aboriginal site may:

- exist in any area of Western Australia.
- not have been recorded in the Register of Aboriginal Sites or elsewhere.
- not have been identified in previous heritage surveys or reports on that area but remains fully protected under the Act.

Therefore, the absence of any reference to an Aboriginal site in any area is not conclusive. Consultation with relevant Aboriginal communities and native title claimants is recommended to identify any additional Aboriginal sites that may exist and what, if any further heritage surveys may be required

## **Register of the National Estate**

Register of the National Estate (RNE) is a list of natural, Indigenous and historic heritage places throughout Australia.

It was originally established under the Australian Heritage Commission Act 1975. Under that Act, the Australian Heritage Commission entered more than 13,000 places in the register. In 2004, responsibility for maintaining Register shifted to the Australian Heritage Council, under the Australian Heritage Council Act 2003 (AHC Act).

Following amendments to the *Australian Heritage Council Act 2003*, the Register of the National Estate (RNE) was frozen on 19 February 2007, which means that no new places can be added, or removed.

The Register will continue as a statutory register until February 2012. During this period the Minister for the Environment, Heritage and the Arts (the Minister) is required to continue considering the Register when making some decisions under the *Environment Protection and Biodiversity Conservation Act* 1999 (EPBC Act).

This transition period also allows states, territories, local and the Australian Government to complete the task of transferring places to appropriate heritage registers where necessary and to amend legislation that refers to the RNE as a statutory list.

From February 2012 all references to the Register will be removed from the EPBC Act and the AHC Act. The RNE will be maintained after this time on a non-statutory basis as a publicly available archive.

On 1 January 2004, a new national heritage system was established under the Environment Protection and Biodiversity Conservation Act 1999 (EPBC Act). This led to the introduction of the National Heritage List, which was designed to recognise and protect places of outstanding heritage to the nation, and the Commonwealth Heritage List, which includes Commonwealth owned or leased places of significant heritage value.

The establishment of this national system was in line with a 1997 agreement by the Council of Australian Governments that each level of government should be responsible for protecting heritage at the appropriate level. The Australian Government's role in relation to heritage is to focus on protecting places of world and national heritage significance and on ensuring Commonwealth compliance with state heritage and planning laws. Each state and territory government, and local government, has a similar responsibility for its own heritage.

As a result, there was a significant level of overlap between the Register of the National Estate and heritage lists at the national, state and territory, and local government levels.

#### Status: Indicative

Data provided to or obtained by the Australian Heritage Council or the former Australian Heritage Commission has been entered into the database and the place is at some stage in the assessment process. A decision on whether the place should be entered in the Register has not been made.

#### Status: Interim

The place was in the Interim List at 1 January 2004 when the Australian Heritage Commission was abolished. The place had been publicly proposed for entry in the Register.

#### Status: Registered

The place is in the Register of the National Estate. Although some places may be legally registered because they are within a larger registered area they may not necessarily possess intrinsic significance.

# National Trust of Australia (WA) Classified List

The National Trust of Australia (WA) (or NTWA) is the pre-eminent, independent community based heritage organisation in Western Australia. It was established by the National Trust of Australia (W.A.) Act 1964.

It maintains a Classified List of heritage sites and properties that have been assessed by an expert technical committee as significant under the Burra Charter. This list includes buildings, precincts, cemeteries, natural landscapes, monuments and other historic sites. Currently (2011) there are over 1700 classified items on the list.

Classification by the NTWA has no legal status, so the rights of owners or custodians of sites are not impinged in any way. It is an acknowledgement that a property or site has heritage significance and it is hoped that owners and custodians will respect this classification. The NTWA will offer conservation advice and will support any applications for financial assistance through funding bodies such as Lotterywest.

ASS NO	Name	Catchment	Heritage Listing					
The names given to these places are what the building was originally called		Local Government Inventory	State Register of Heritage Places	DIA Registered Site	Register of the National Estate	National Trust of Australia (WA) CL		
1447	Agricultural Bank of WA	Town	Considerable					
1431	Bayley Brothers Butcher Shop	Town	Considerable					
1141; 2622; 2623; 3747	Berridge Building	Town	Considerable					
3030	Boat & Angling Club Slipway	Town	Considerable					
1209	Butter Factory	Town	Exceptional					
1537	Commercial Building (1)	Town	Some/ Moderate					
1537	Commercial Building (2)	Town	Considerable					
3086	Coronation Park	Town	Considerable					
1143	Country Women's Association Rest Rooms	Town	Considerable					
5079	Craigs Building	Town	Considerable					
1162	Denmark Co-Op	Town	Considerable					
3020	Denmark Frail & Aged Lodge	Town	Considerable					
1164	Denmark Hotel	Town	Considerable					
1163	Denmark Masonic Hall	Town	Considerable					
3074	Denmark Primary School	Town	Some/ Moderate					
3074	Denmark Primary School Reserve	Town	Exceptional					
3212	Denmark Public Cemetery	Town	Considerable					
3027	Denmark River Railway Bridge	Town	Exceptional					
	Denmark River Traffic Bridge	Town	Considerable					
3056	Denmark War Memorial	Town	Considerable					
3850; 3881- 3886	Ediboro House	Town	Considerable					

ASS NO	Name	Catchment	Heritage Listing					
The names given to these places are what the building was originally called		Local Government Inventory	State Register of Heritage Places	DIA Registered Site	Register of the National Estate	National Trust of Australia (WA) CL		
1279 1339 5463 1229 1401	Federal Street Precinct	Town	Exceptional					
3117	Group School	Town	Considerable					
1139	House at 12 Welsh Street	Town	Some/ Moderate					
1517	House at 24 Price Street	Town	Considerable					
1210	House at 44 Hollings Road	Town	Considerable					
1134	House at 61 South Coast Highway	Town	Considerable					
1294	House at 90 Strickland Street	Town	Considerable					
2257	House at 2146 South Coast Highway	Town	Considerable					
3117	Infant Health Centre	Town	Considerable					
3188	John Clark Memorial Bandstand	Town	Considerable					
	Karri Trees - East	Town	Exceptional					
	Karri Trees - West	Town	Exceptional					
	Mitchell Street Precinct	Town	Exceptional					
1528	Moreton Bay Fig Tree	Town	Considerable					
1361	Murphy's Workshop	Town	Considerable					
3035	Nash Franz Scout Hall	Town	Considerable					
1354	Nockold's Second Building	Town	Exceptional					
2539	Nockold's Store	Town	Exceptional					
5603	Old Denmark Agricultural College	Town	Considerable				Yes	
3048	Old Denmark District Hospital	Town	Exceptional	14171				
3020	Old Frail and Aged Lodge Grounds	Town	Exceptional					
3050	Old Methodist Church	Town	Exceptional	14403				
3256	Old Police Station	Town	Considerable					
3140	Old Post Office	Town	Considerable					
3069; 5589	Old Railway Station	Town	Considerable					
3140	Station Master's House	Denmark	Exceptional					
3814	Old Town Dam	Denmark	Considerable					
3048	Peace Tree at Old District Hospital	Denmark	Considerable					

ASS NO	Name Catchment		Heritage Listing				
The names given to these places are what the building was originally called		Local Government Inventory	State Register of Heritage Places	DIA Registered Site	Register of the National Estate	National Trust of Australia (WA) CL	
3117	Plane Tree	Town	Considerable				
3080; 3013	Poison Point	Town	Exceptional		4580		
3140	Railway Precinct	Town	Exceptional				
3097	RSL Memorial Hall	Town	Considerable				
3091	Seventh Day Adventist Church	Town	Considerable				
1132	St Leonard's Anglican Church	Town	Exceptional			Registered 17663	Yes
3014	St Mary's Roman Catholic Church	Town	Considerable				
	Strickland Street Precinct	Town	Exceptional				
1117	Teacher's Quarters	Town	Considerable				
3065; 3027	The Esplanade	Town	Considerable				
5018	The Rectory	Town	Exceptional				
3178	Uniting Church	Town	Some/ Moderate				
2187; 2978	Urban Bushland – Greenbelt Reserve	Town	Exceptional				
3197 3194	Urban Bushland – Industrial Estate Reserve	Town	Exceptional				
3814	Urban Bushland – Jamieson Hill	Town	Exceptional			Interim 16810	
3181	Urban Bushland – Paterson Street Reserve	Town	Exceptional				
4059	Urban Bushland – Pioneer Park	Town	Exceptional				
3035	Urban Bushland – Recreation Centre and Oval Reserve	Town	Exceptional				
3065; 3027; 3188	Urban Bushland – River Reserve	Town	Exceptional				
3121	Urban Bushland – South Coast Highway	Town	Exceptional				
3164	Urban Bushland – Teesdale Lane Reserve	Town	Exceptional				
1591	Waiting House	Town	Considerable				
3097	WW2 Gun and Carriage	Town	Exceptional				
1228	Yurnga	Town	Considerable				
3239	Harewood Forest	Denmark	Considerable				
417	Harewood School	Denmark	Considerable				
	Karri and Marri Trees – Mount Barker Road	Denmark	Exceptional				

ASS NO	Name	Catchment	Heritage Listing				
The names given to these places are what the building was originally called		Local Government Inventory	State Register of Heritage Places	DIA Registered Site	Register of the National Estate	National Trust of Australia (WA) CL	
5491; 1008	Karri Trees – Lights Road	Denmark	Exceptional				
	Kwoora Kaip/ Blue Lake	Denmark	Exceptional		4553		
	Kwoorabup Beela/ Denmark River	Denmark	Exceptional		22081		
866	Mambray Park	Denmark	Some/ Moderate				
3239	Millars Remnant Rail Lines and Bridges	Denmark	Considerable			Indicative 103102	Yes
360 (Current); 3052 (Original)	Mt Lindesay School	Denmark	Considerable				
3047	Mt Shadforth Reserve	Denmark	Exceptional			Interim 9364	
3011; 3025	Mt Hallowell Reserve	Denmark	Exceptional				
857	Myers Packing Shed	Denmark	Considerable				
403	Powley's House	Denmark	Considerable				
2619	Possum Tappers Cave	Denmark	Exceptional				
3041	Scotsdale Hall	Denmark	Exceptional				
	Wilson Inlet	Denmark	Exceptional		5707	Indicative 100364	
805	Wynella	Denmark	Considerable				
3300	1927 Rail Line	Нау	Considerable				
	Genulup Beela/ Hay River	Hay	Exceptional				
	Reso Seats	Нау	Considerable				
	Springdale Beach Ochre Source	Нау	Exceptional		4643		
3494	Group Settlement House (Parryville)	Kordabup	Considerable				
3073	Parry Beach Settlement	Kordabup	Considerable				
3066	Parryville School	Kordabup	Considerable				
3008	Pint Hillier Cairn	Kordabup	Considerable				
3057	Tingledale School	Kordabup	Considerable				
3250	Devon and Cornwall Group Park	Kent	Considerable				
	Forest Hill and Moriarty – Camballup Trails	Kent	Considerable				
3125	Kentdale Halls	Kent	Considerable				
	Kordabup Beela	Kent	Exceptional				
3902	Shingle Hut & Stables	Kent	Exceptional				
	Bow River	Bow	Exceptional				
259	Hazelvale School & Teacher's Residence	Bow	Considerable				

ASS NO	Name	Catchment	Heritage Listing				
The names given to these places are what the building was originally called		Local Government Inventory	State Register of Heritage Places	DIA Registered Site	Register of the National Estate	National Trust of Australia (WA) CL	
3107	Original Peaceful Bay Settlement	Bow	Exceptional				
32	Parker Hall	Bow	Considerable				
32	Parker's House	Bow	Considerable				
3843	Tree Top Walk	Bow	Exceptional				
162	Bernard Bellanger Home	Frankland	Some/ Moderate				
3334	Karri Cottage	Frankland	Considerable				
	Kwakoorillup Beela/ Frankland River	Frankland	Exceptional				
197	Mrs Smith's Haberdashery Store	Frankland	Some/ Moderate				
3019	Monastery Landing	Frankland	Exceptional				
213	Nockold's Store	Frankland	Some/ Moderate				
283	Nornalup Tea House	Frankland	Exceptional				
3878	Old Nornalup Hospital	Frankland	Exceptional				
251	Old Nornalup Post Office (2)	Frankland	Some/ Moderate				
	Sappers Bridge	Frankland	Exceptional				
196	The Bungalow	Frankland	Considerable				
307	Tobacco Kiln	Frankland	Exceptional				
284	Wilkies	Frankland	Considerable				

