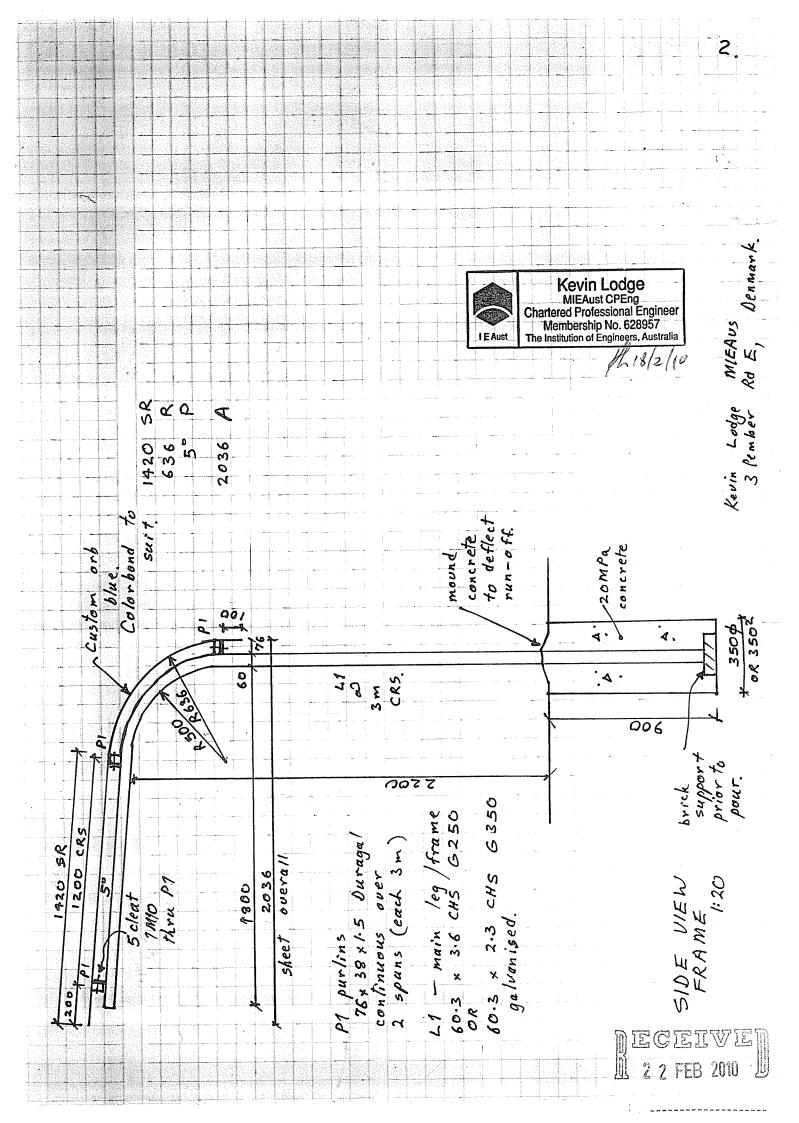
APPENDIX III - APPLICATION FOR PLANNING CONSENT

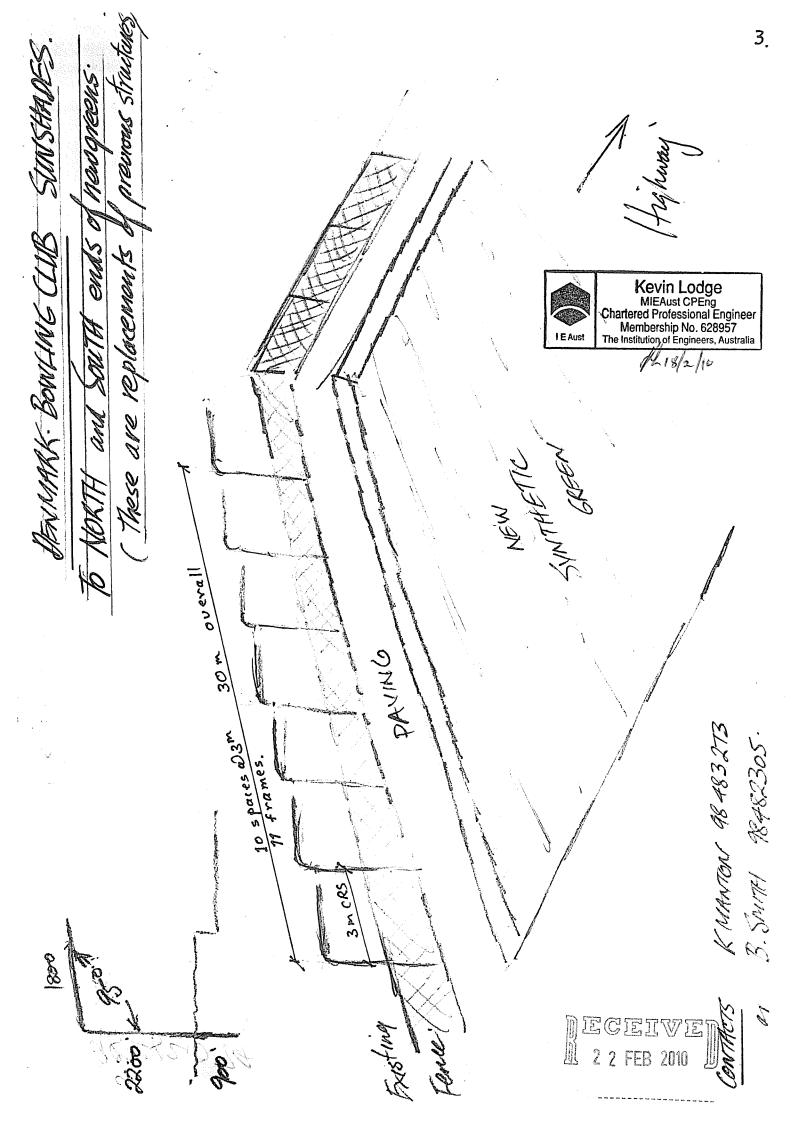
SHIRE OF DENMARK - TOWN PLANNING SCHEME NO 3

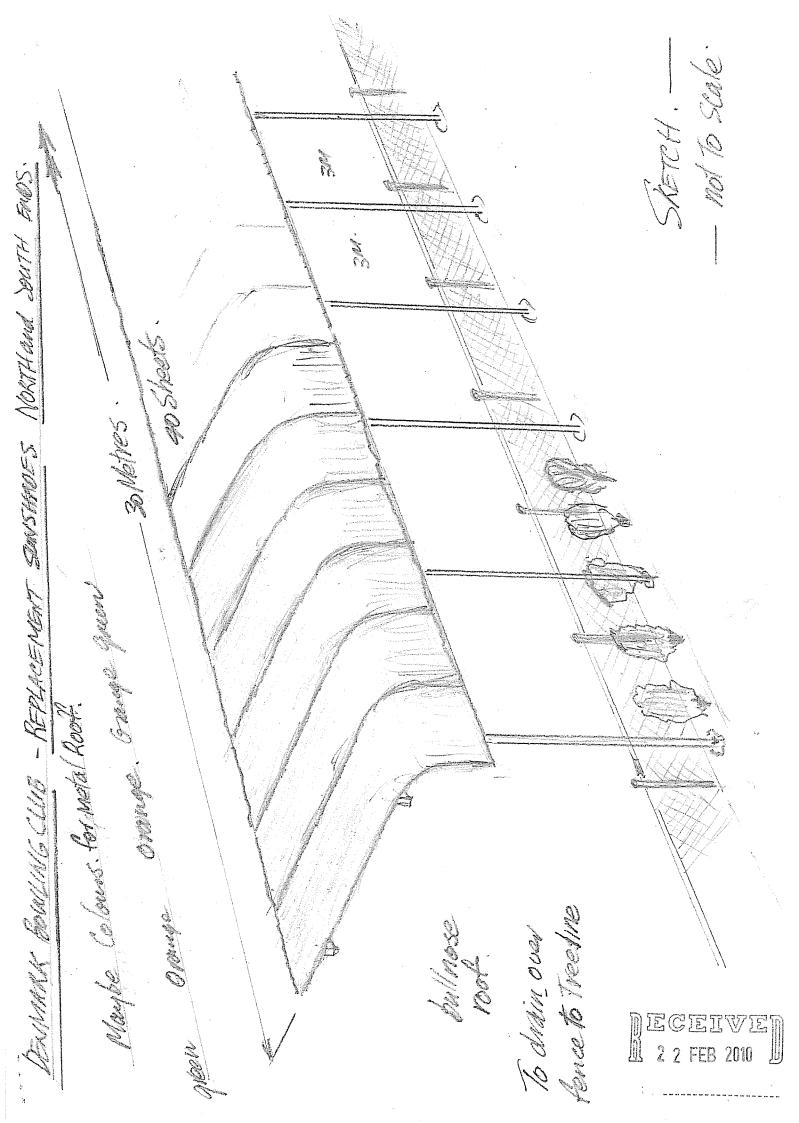
Name/s of owner/s Surname: . of land on which leaned from development is proposed: Other Names: Address_in/full: Norea Submitted by: Address for correspondence: レント ...Email:.*l*/ Locality of Development: Description of Land: Street: Lot No: 1109 Location No:..... Street No: NOT APPLICABLE Plan or Diagram: NOT APPLICABLE Certificate of Title: Volume: Folio: NOT APPLICABLE NOT APPLICABLE Juns & ha Development Proposed: Approximate Cost of Proposed Development: 🎣 Estimated time of Completion; Signature of Applicant: Date: Signature of all Owner/s: (if not the Applicant) Date: This form is to be submitted in duplicate with two copies of the A3 plans (four copies if applying for a building licence). This is not an application for a building licence. A separate application is required for a building licence.


Attachn

lares New replaced provens Sanshede Soci / 2 lak Albane Occure OF South new fence. CM = 5 Mestres All st wet 6 CREM 1-5 37.10M 37. 20:11-CLUD HOUSS R-R EXIS Hung Sunshadle 2.0 . J C. C. L. Martin State Ker. A. 34.15M a) Chesh Alant Color Berry House SONLING tal t TORNELLE. and server and and Direction of play. replacing prenais Sum brack Ken 7ED 2010 EÏ EC **OFFICE COPY** FEB 2010 2










SHIRE OF DENMARK

MUNICIPAL HERITAGE INVENTORY PLACE RECORD FORM

LGA Place No: 3

Bowling Club

Photograph of the place



LOCATION

HCWA Referenc	e Number			
Other Reference	Number			
Name of Place		Denmark Bowling Club		
Other Name (1)		Denmark Railway Station		
Other Name (2)				
Location/Addre	SS			
Street Number and Name		Reserve 20403, Morgan Road		
Suburb/Town		Denmark		
Land Description	1:			
Reserve No.	Lot/Location No.	Plan/Diagram	Vol/Folio	<u> No</u>
20403			l	

2

Management Category

C

SHIRE OF DENMARK MUNICIPAL HERITAGE INVENTORY

DESCRIPTION

ient ry

Construction Date (1)	a a la servición de la competencia de l	1929	
Construction Date (2)		1960s	
Source/Details			
Site Type		Sport clubhouse	
Use(s) of Place			
Original		Denmark Railway Station	
Present		Bowling Club	
Other			
Architect/Designer (1)			
Construction Materials:	en en sjalen en gesta		
Walls	Timber		
Roof	Tiles		
Other			
Modifications		Many	
Condition		Good	
Integrity (how much of the original fabric is intact?):		Position changed and many additions	
Description			

The Bowling Club is on the eastern side of the Denmark River next to the Highway just over the Bridge. The exterior walls are timber and the old roof has been replaced by tiles. It is a long rectangular building that has had a number of changes that hide the facade of the clubhouse.

SIGNIFICANCE

Historic theme (s)	Community efforts	
Subtheme (s)	Recreational Institutions	
Statement of Significance		

This clubhouse has social and historic heritage significance. In the early 1960s the Bowling Club had no Clubhouse and as all organisations at that time, very little funds. The Railway line, built in 1929 and closed in 1950s, had been cleared and all buildings on the station site were to be sold. At the instigation of Shire Clerk F W Timothy, the Club tendered for and bought (through money raised by a Council loan) the station building which was transported and erected on the present reserve.

Over the years alterations have taken place by filling in the old verandah and including it in the Clubroom but the essential character of the building remains as it was.

Management Category	Category C Retain and conserve if possible: endeavour to conserve the significance of the place through the provisions of the Town Planning Scheme. A more detailed Heritage Assessment/Impact Statement* may be required before approval given for any major redevelopment or demolition. Photographically record the place prior to demolition.
Listing and Assessment	
Assessor (s) Name	Assessor (s) Address/Phone
Community Committee	Shire of Denmark Ph. 098 481106
Heritage Listings	So that Heritage Listings can be updated regularly, a separate index of these Listings is located at the end of this report. For current information it will be important to check the various listings for the places with the Heritage Council of WA, National Trust and Australian Heritage Council, as they are continually expanding their databases.