





Premier Off-Road Cycle Touring



Denmark Shire Council 21 June 2011











Today's presentation



- What is the Munda Biddi Trail?
- Trail alignment considerations
- Trail alignment options
- Concept alignment to coast

What is the Munda Biddi Trail?

- Munda Biddi means 'bush track' in Noongar language
- A long distance off-road cycle touring trail – 1000km
- A safer and more scenic alternative to cycling on busy roads
- Caters for families, groups, beginners and experienced cyclists
- Links towns and communities
- Creating sustainable economic benefits for communities



Vision for the trail





To create an iconic, sustainable and world-class off-road cycling trail that showcases the unique natural and cultural features of south west Western Australia.'





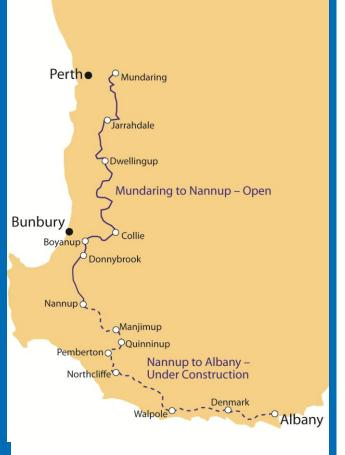


Trail types

- 1. Existing roads or tracks
- 2. Unused roads, relegated tracks or railway formations that have become overgrown
- 3. Purpose built single track (less than 10%)



Progress to date



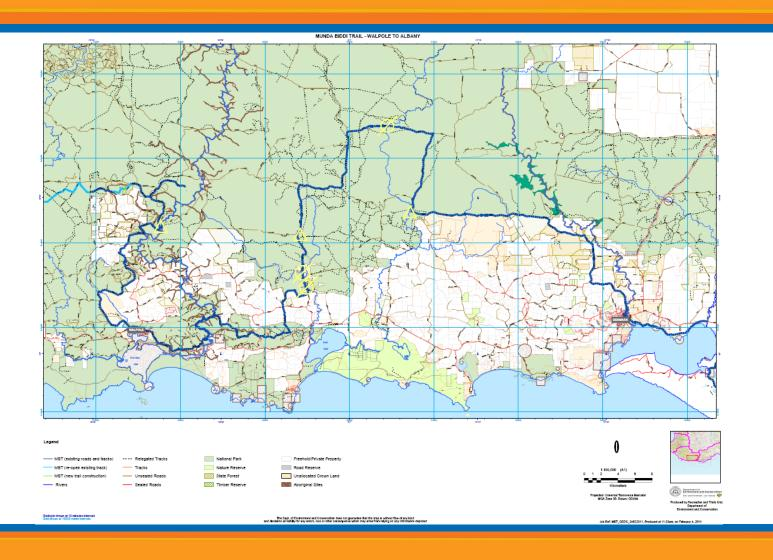
- Mundaring to Collie 332km (completed in 2004)
- Collie to Nannup 165km (completed 2008)
- Nannup to Walpole (construction commenced & in planning)
- Walpole to Albany (construction commenced & in planning)

Trail alignment considerations

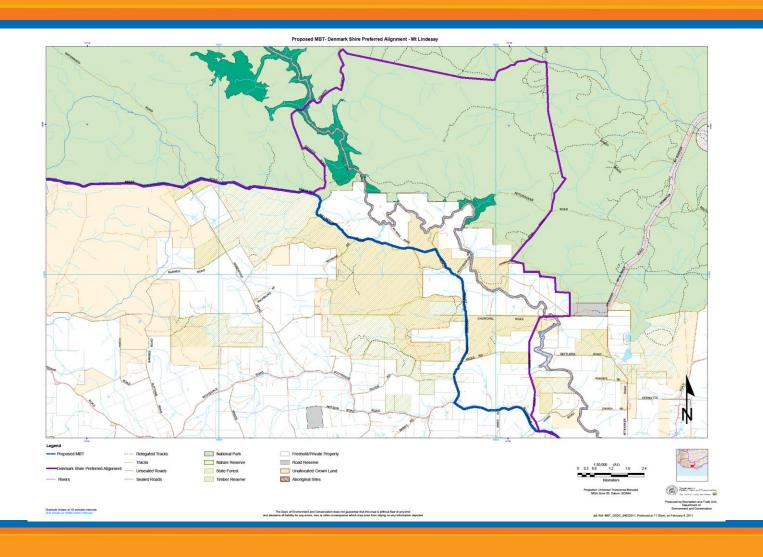
Provide an iconic experience while considering:

- Beautiful vistas and natural environments
- A touring trail (luggage of 20kg in pannier bags or trailer)
- Campsite every 35 45 km apart and away from town sites
- Low traffic roads and bush tracks, firebreaks and disused railway formations
- Purposed built single track (less than 10%)
- Predominantly gentle grades
- Avoid sandy & heavy clay soils
- Existing crossings and bridges where possible
- Erosion management
- Indigenous heritage and environmental sensitivities

Trail alignment options



Trail alignment options



Concept alignment to coast

Main motivators;

- Environmental sensitivities of Mt Lindesay alignment;
- Coastal option for Munda Biddi Trail; and
- User experience

Concept alignment to coast



Further investigation required

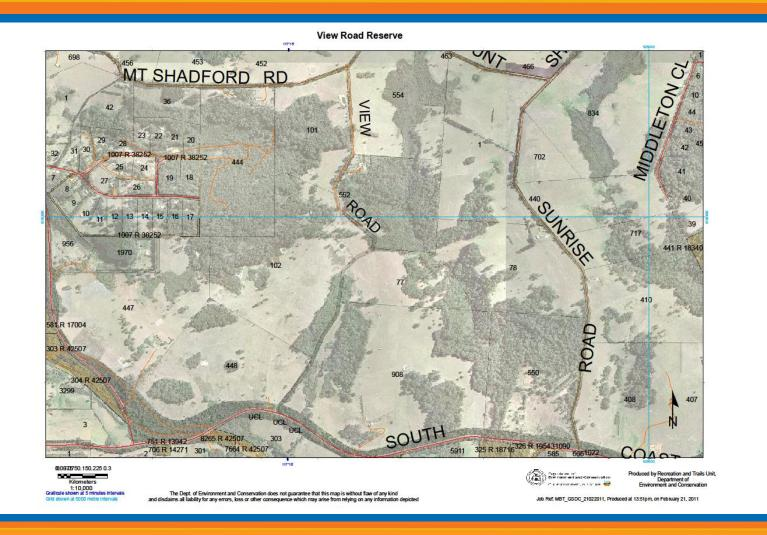
- Use of Shire reserves
- Approval from Main Roads WA to use South Coast Hwy road reserve
- Environmental impact evaluation
- Indigenous heritage approval for sections of new trail
- Future trails planned for Lights Beach to Ocean Beach

For Council consideration

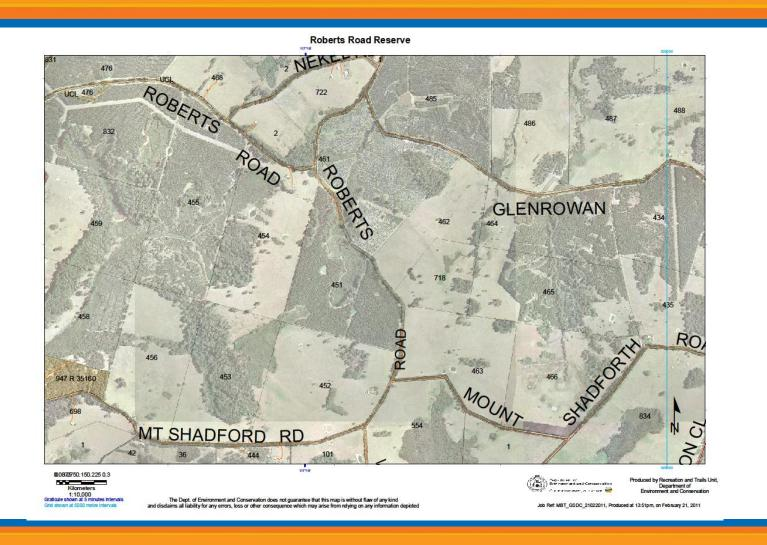
The possibility of the Munda Biddi Trail alignment through Shire reserves such as;

- View Road
- Roberts Road
- Reserve that connects Scotsdale and Roberts Roads

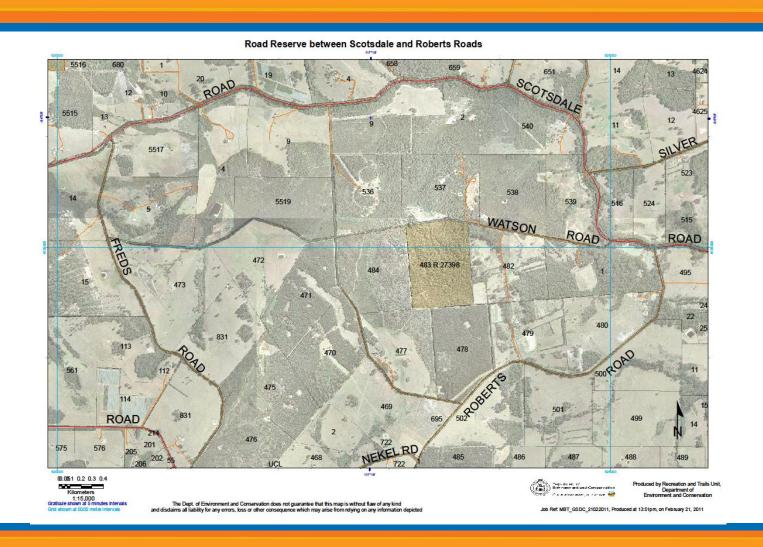
View Rd reserve



Roberts Rd reserve



Road reserve – Scotsdale & Roberts



Ego Biddi Traii





Alena Kessell MBT Project Officer – Denmark to Walpole

p: 9842 4592 m: 0457 512 804

alena.kessell@dec.wa.gov.au

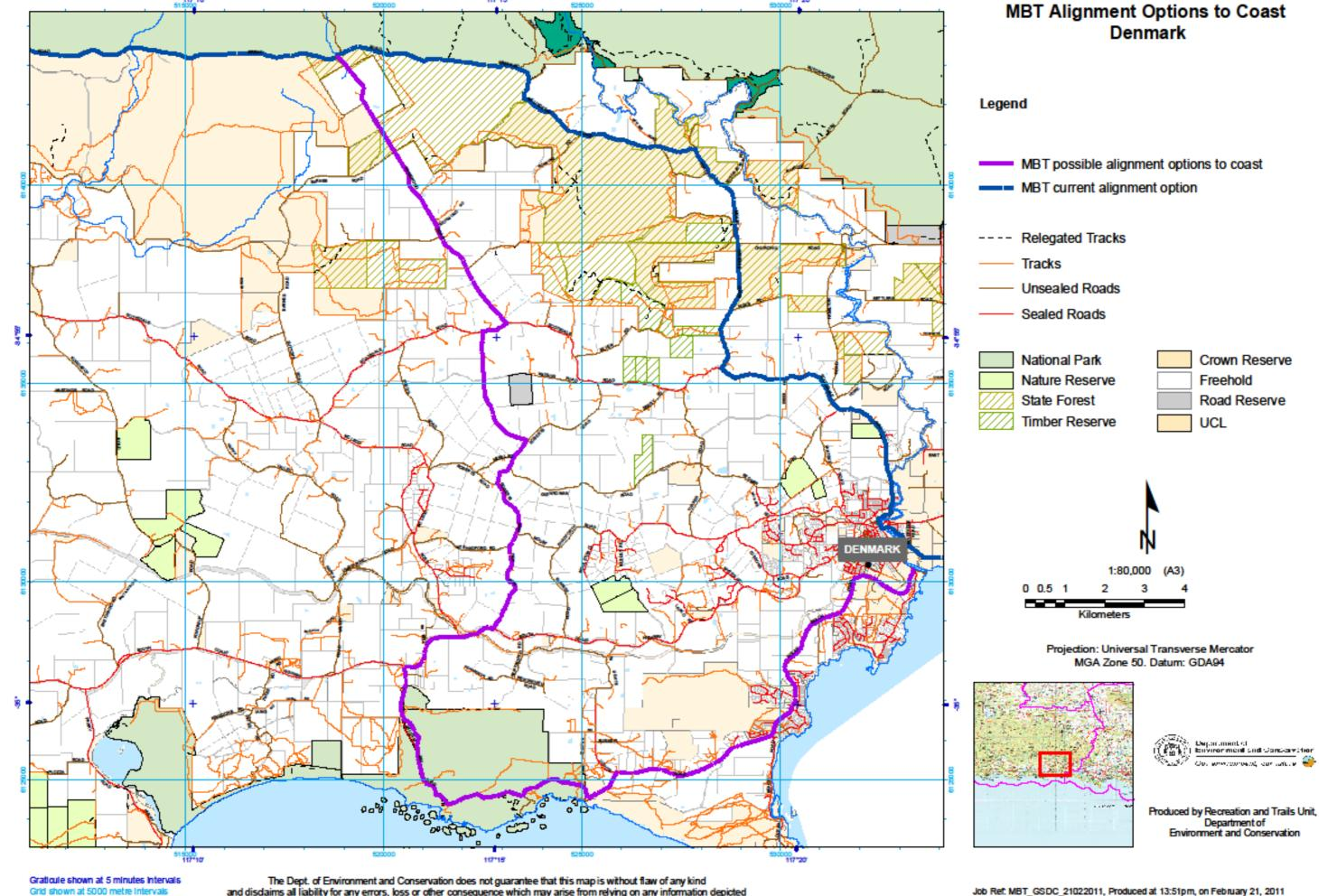












Attachment 11.