SERVI Client Date	Date 19/10/2011 House # 21			Road Descr. Kerbing Condition Footpath	Bitumen Mountable - Bitumen		tra YES ver YES IEAD	DENNYS Wm. HAYES AND ASSOCIATES SURVEYING CONSULTANTS				
Lot No. Area Suburb	943 10,609m² Denmark	Street Shire	Barnett Str Brazier Str DENMARK	eet	Condition Soil Drainage	- Sandy Good	Coastal Zone Fencing and other improvements	NO AS SHOWN		MULL	RIFIELD PLAC ALOO WA 602 HONE 9401 49 9307 3072	.7 94
Plan Volumn	171283 69	Zoning Folio	95A		Vegetation	Grass Cover/Scrub	Special Features	NIL	SURVEY J/N: 000000	Date: 19/10/2011	SCALE: 1: 200	DRAWN: xxxx

NOTE: THIS SURVEY DOES NOT GUARANTEE CORRECT PEG OR FENCE LOCATIONS





LANDSCAPING LEGEND




PROPOSED PUBLIC LANSCAPING AREAS SHRUBS AND LAWN - EXTENT AS PER PLAN

PROPOSED PRIVATE LANSCAPING AREAS SHRUBS AND LAWN - EXTENT AS PER PLAN

RETICULATION ALL GARDEN BEDS AND VERGE AREAS TO BE RETICULATED AS PER COUNCIL REQUIREMENTS.



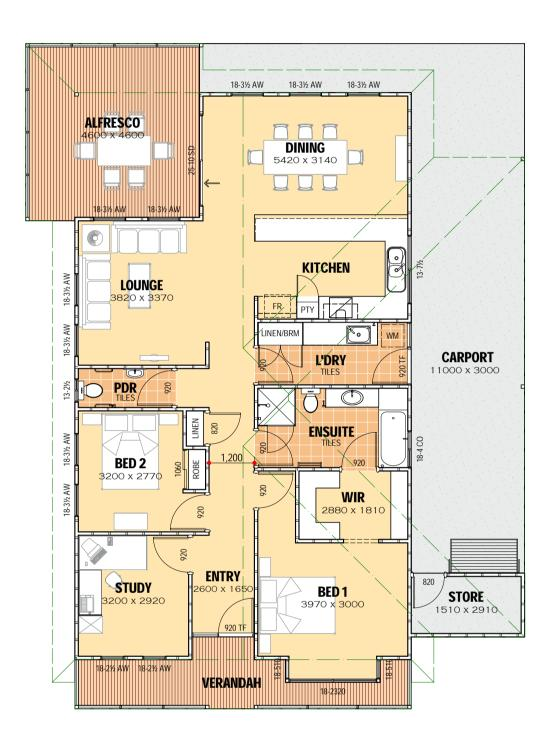


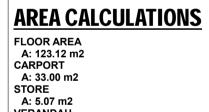


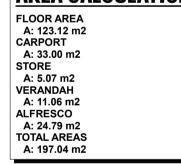
PROPOSED 5 GROUPED DWELLINGS FOR: SAMSON HOMES / RETIREES WA (Inc) ADDRESS: DEFINE CREATIONS DESIGN & DRAFTING PHONE 08 9390 4831 MOBILE 0408 942 040 MOBILE 0408 942 040

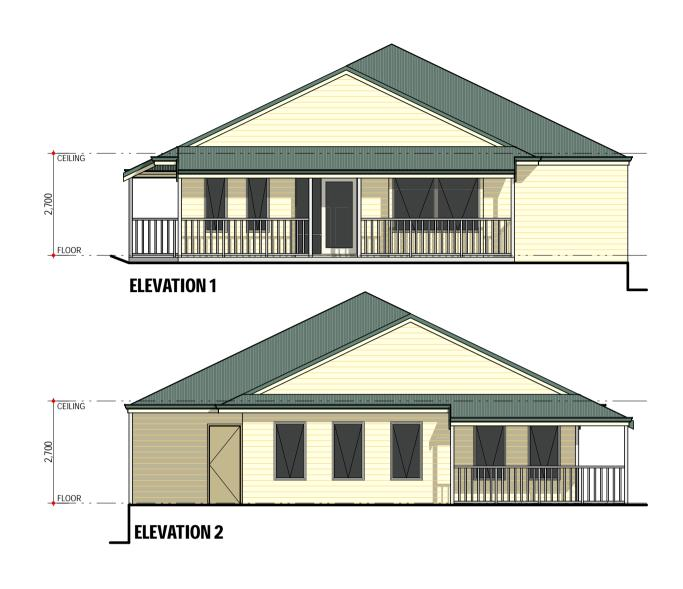
WHICH DO NOT INCLUDE PLASTER OR	DIMENSIONS SHOWN ON FLOOR I ARE RAW DIMENSIONS ONLY SH DO NOT INCLUDE PLASTER OR U BEADING TO BRICKWORK. ALL DIMENSIONS TO BR			Supervisor without delay.	TIME: 22:59:18	25 June 2014 DRAWN:
DOWNPIPE LOCATIONS ARE INDICATIVE ONLY AND MAY BE CHANGED AT BUILDER'S DISCRETION.		ENGINEER'S DI Ref. Eng. D		COASTAL CATEGORY	ISSUED FOR: PLANNING DA	DKW CHECKED: DKW
ROOF BEAMS ARE SHOWN DIAGRAMATICALLY ONLY.	PART S	ITE PLAI	N			© Copyright
FLOOR WASTES / CEILING VENTS SHOWN DIAGRAMATICALLY ONLY.	SHEET NU	MBER :	1	of 3	SCALE: 1:200	JOB NO: 140304

















TYPICAL FLOOR PLAN & ELEVATIONS SCALE 1:100

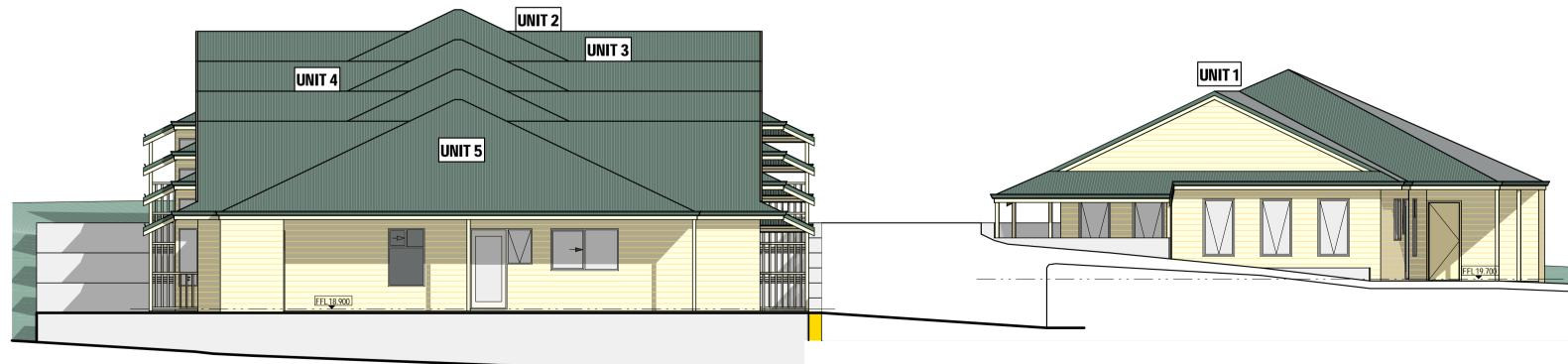




BARNETT ELEVATION 2



INTERNAL ELEVATION 3



ELEVATION 4

VARIATIONS:		
BUILDER:	<u></u>	
CLIENT(S):	<u>'_/_</u>	
WITNESS:	<u>'_/_</u>	
PROFESSIONAL . QUALITY .		PROPO:
INNOVATIVE. Timeless		SAM
And a second		ADDRES

PROPOSED 5 GROUPED DWELLINGS FOR: SAMSON HOMES / RETIREES WA (Inc)

 DEFINE CREATIONS
 ADDRESS:

 LOT 943 (#21) BARNETT STREET, Cnr. BRAZIER STR

 DENMARK.

.

		ALL DIMENSIONS SHOWN ON FLOOR	DO NOT SCAL	E FROM THIS	DRAW	/ING		LAST OPENED DATED:	DATE:
	DA PLAN SEI.	ALL DIMENSIONS SHOWN ON FLOOR PLAN ARE RAW DIMENSIONS ONLY	All Sub-contracto	rs to check dime	nsions &	notes prior to ini	tiating works.	Mon 25 Aug 2014	25 June 2014
		WHICH DO NOT INCLUDE PLASTER OR					TIME: 22:59:18	DRAWN:	
			ALL DIMENSIO					ISSUED FOR:	DKW
			WIND RATING	ENGINEER'S	DETAI	L COASTAL C	ATEGORY		CHECKED:
		INDICATIVE ONLY AND MAY BE	N1	Ref. Eng.	Det.	No		PLANNING DA	DKW
_		CHANGED AT BUILDER'S DISCRETION.						UBD MAP REF.	DRW
5T	REET,	ROOF BEAMS ARE SHOWN	STREET	⁻ Eleva	TIO	NS			© Copyright
	/	DIAGRAMATICALLY ONLY.							JOB NO:
		FLOOR WASTES / CEILING VENTS	SHEET NU		3	OF 3	Δ1/	SCALE: 1 :100	140304
		SHOWN DIAGRAMATICALLY ONLY.	SHEET NU	WIDER .	J		"	JUALE. 1.100	140304

SCHEDULE OF SUBMISSIONS: PROPOSED FIVE GROUPED DWELLINGS – NO.21 (LOT 943) BARNETT STREET, DENMARK (2014/113; A3127)

Submission Number	Name & Address	Verbatim Submission	Planning Services Comment
S1	Details omitted as per Council Policy. Submitter is a nearby landowner.	In regards to the above application, I would like to express my concern regarding this development and the removal of public open space. I understand that housing for the elderly is very important but perhaps this could be located closer to the already established Amaroo Village?	Whilst reserved for Parks and Recreation in the Scheme, the site has been subject to a Conditional Tenure (previously referred to as Crown Grant in Trust) for the sole purpose of "Pensioners' Homes Site" since 1966.
		This particular piece of land is used by many walking in and out of town as well as parking overflow from the markets and the set up of the Christmas parade. I'm not sure why the Shire is determined to rid us of public open space especially so close to town. We do not want Denmark to turn into a concrete jungle as Denmark's beauty and attraction is in its natural surroundings and open spaces.	Whilst the land has been used by the community as parking overflow and the starting point for the annual Christmas parade, the subject lot is not under the care and control of the Shire and is not public land as such. In regards to being used as a walking track, it is recommended that a condition on the Planning Approval requiring the provision of a footpath along the southern side of Barnett Street abutting the subject property.
S2	Water Corporation	Our advice on this application is that there is a sewer that traverses the lot. The sewer requires an easement for protection, as it is not to be built over, even though this application does not do that, it avoids any doubt for future development of the Lot. Further advice on this matter will be provided at building application stage.	Advice note included that the proponents liaise directly with the Water Corporation on this matter as there is no mechanism via this planning process to achieve the easement and this situation has been in place for many years now without an easement.
S3	Department of Lands	I wish to advise you that the Department of Lands has no comments or objections towards the proposal.	Noted.