Shire of Denmark Town Planning Scheme No. 3 Amendment No. 151



21 DECEMBER 2021 - ATTACHMENT 9.1.1a

SHIRE OF DENMARK TOWN PLANNING SCHEME No. 3 AMENDMENT No. 151

File No:	••••	•••••••••••
Part of A	genda:	

MINISTER FOR PLANNING

Proposal to amend a Local Planning Scheme

1.	Local Authority:	Shire of Denmark
2.	Description of Local Planning Scheme:	Town Planning Scheme No.3
3.	Type of Scheme:	District Zoning Scheme
4.	Serial No. of Amendment:	151
5.	Proposal:	To Amend Appendix XIII – Schedule of Tourist Zones – Tourist Zones 1 Conditions of Tourist Use (ii), of the Scheme Text to facilitate future tourist development of the balance lot through separate ownership.

A) PLANNING AND DEVELOPMENT ACT 2005

RESOLUTION DECIDING TO AMEND A LOCAL PLANNING SCHEME

Shire of Denmark Local Planning Scheme No. 3 Amendment No. 151

RESOLVED that the Council, in pursuance of Section 75 of the *Planning and Development Act 2005*, amend the above Local Planning Scheme by:

1. Amending Appendix XIII – Schedule of Tourist Zones – Tourist Zone 1 Condition (ii), of the Scheme text by deleting the following wording:

"Subdivision of Lot 84 (proposed Lot 2) shall be by way of strata title only."

2. Amending Appendix XIII – Schedule of Tourist Zones – Tourist Zone 1 Condition (ii), of the Scheme text by inserting the following wording:

"Subdivision of Lot2 shall be of strata title only, except to create a single freehold lot for the portion of the site containing lots SR19 – SR26 (inclusive) as shown on the Karri Mia Development Plan: 09-16-DP(t), or any minor variation thereto approved by Council."

This Amendment is STANDARD under the provisions of the Planning and Development (Local Planning Scheme) Regulations 2015 for the following reason(s):

- a) An amendment relating to a zone or reserve that is consistent with the objectives identified in the scheme for that zone or reserve.
- b) The proposal is a text only amendment to amend and/or delete provisions relating to the existing Tourist Zone 1.
- c) The proposal will have minimal impact on land in the scheme area that is not subject to the amendment.
- d) The proposal will not have any significant environmental, social or economic governance impacts on land in the scheme area

Dated this	day of 20	
		Chief Executive Office

AMENDMENT REPORT

DOCUMENT CONTROL

Control Version	Date	Status	Distribution	Comment
А	31.7.2021	Draft	QA	

Prepared by: SW

Reviewed by: DC

Date: 14 September 2021

Job Name: Lot 2 (Plan 403140) Mount Shadforth Road, Shadforth

Version: A

TABLE OF CONTENTS

1	INTRO	DUCTION	6
2	BACKG	ROUND AND CONTEXT	7
	2.1	BACKGROUND & CONTEXT	7
	2.2	LEGAL DESCRIPTION	ERROR! BOOKMARK NOT DEFINED.
3	PLANN	IING CONTEXT	9
	3.1	STATE PLANNING	9
	3.2	SHIRE OF DENMARK TOWN PLANNING SCHEME NO. 3	10
	3.3	LOCAL PLANNING	11
4	LAND (USE CONSIDERATIONS	12
	4.1.1	ACCESS	12
	4.1.2	POWER AND TELECOMUNICATIONS SUPPLY	12
	4.1.3	WATER SUPPLY	12
	4.1.4	STORMWATER DRAINAGE	12
	4.1.5	EFFLUENT DISPOSAL	12
5	FORMA	AL PROPOSAL	13
	5.1	SCHEME AMENDMENT	13
6	CONCL	USION	14

FIGURES

Figure 1 Location Plan Figure 2 Site Plan

Figure 3 Town Planning Scheme No. 3 extract

1 INTRODUCTION

This amendment has been prepared by Williams Consulting on behalf of the landowner to support the proposal to amend the provisions within the Shire of Denmark Town Planning Scheme No. 3 (**TPS 3**) relating to Tourist Zone 1 (**T1**).

A review of the current planning framework has highlighted that the Shire of Denmark Local Planning Scheme is overly prescriptive in relation to subdivision of the site by way of strata title only, which is considered impractical to administer and creates development investment uncertainty.

The purpose of this amendment to the Shire of Denmark Town Planning Scheme No. 3 is to enable Lot 2 (Plan 403140) Mount Shadforth Road, Shadforth (the 'site') to be subdivided into two (2) green title lots, allowing for separate ownership of the balance lot from the Karri Mia development. Importantly, further subdivision of the balance lot will be required to occur by way of strata title only.

This amendment proposes the following text changes to TPS 3:

1. Amending Appendix XIII – Schedule of Tourist Zones – Tourist Zone 1 Condition (ii), of the Scheme text by deleting the following wording:

"Subdivision of Lot 84 (proposed Lot 2) shall be by way of strata title only."

2. Amending Appendix XIII – Schedule of Tourist Zones – Tourist Zone 1 Condition (ii), of the Scheme text by inserting the following wording:

"Subdivision of Lot 2 shall be of strata title only, except to create a single freehold lot for the portion of the site containing lots SR19 – SR26 (inclusive) as shown on the Karri Mia Development Plan: 09-16-DP(t), or any minor variation thereto approved by Council."

Importantly, all other special provisions of TPS 3 and the Local Development Plan relating to T1 will continue to apply, including (but not limited to) development intensity, land use and management.

This report demonstrates the appropriateness of the proposed amendment through the following structure.

- 1. Background and Context
- 2. Planning context
- 3. Land Use Considerations
- 4. Formal Proposal
- 5. Conclusion

2 BACKGROUND AND CONTEXT

2.1 BACKGROUND & CONTEXT

Lot 2 (Plan 403140) Mount Shadforth Road, Shadforth is located approximately 4 kilometres west of the Denmark Town Centre and is deemed to be of high tourism value based on general location and site-specific criteria. The site is located on a major tourist route, and forms part of the Karri Mia Bungalows tourist development. Refer to **Figure(s) 1** and **2**.

The site comprises an area of around 15.4ha of land zoned Tourist Zone 1 ('T1') under the Shire of Denmark Town Planning Scheme No. 3. Over 13.2ha (or 85%) of the site has been subdivided to create 19 individual survey strata lots (contained on a single green title lot), the majority of which have been developed over time with tourist accommodation.

A balance survey strata lot of approximately 2.2ha (or 15%) of the site remains undeveloped vacant land. Although significant efforts have been undertaken by the landowner over a number of years to develop this portion of the site under the existing strata scheme, market feedback has identified a separate strata scheme is required in order to secure investment to facilitate future tourist development.

All survey strata lots (including the balance lot) form a survey strata scheme shown on Strata Plan 72562.

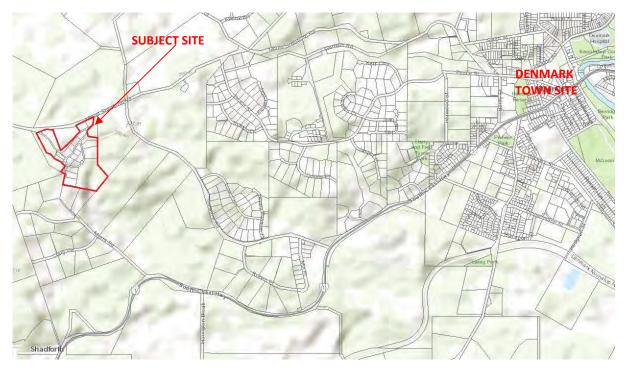


Figure 1 – Location Plan (source: DPLH)



Figure 2 – Site Plan (source: DPLH)

3 PLANNING CONTEXT

3.1 STATE PLANNING

This section summarises the relevant considerations of the policies/bulletins within the context of Tourist Zone 1.

DOCUMENT	SUMMARY
Planning Bulletin 82 – Planning for Tourism	This bulletin sets out the policy position of the Western Australian Planning Commission (WAPC) to guide decision making by the WAPC and local government for subdivision, development and scheme amendment proposals for tourism purposes. In assessing a subdivision application for land zoned for tourism purposes, the WAPC will, among other things including approved or adopted plans and policies, consider whether the proposed lots will: • provide for current and future tourism demand; • have the capacity to accommodate the necessary services, management and support facilities without compromising the character, development flexibility or tourism amenity of the site; • provide the flexibility necessary to facilitate development of a quality tourism facility; The 2011 Bulletin is a review of the 2007 version and a key outcome of the review was"the need for a more strategic and flexible approach to tourism planning to encourage and support investment in the industry."

3.2 SHIRE OF DENMARK TOWN PLANNING SCHEME NO. 3

The site is zoned Tourist Zone 1 (T1) under the Shire of Denmark Town Planning Scheme No. 3 (TPS 3).

The zoning and development standards for T1 are identified under condition (i) of Appendix XIII of TPS 3. The objective of this zone is for tourist accommodation and associated services. Land use permissibility relating to the site is as follows:

- Grouped Dwelling (refer to Condition No. iii) P
- Holiday Accommodation P
- Holiday Home (standard) P
- Home Occupation P
- Manager's Accommodation IP
- Office IP

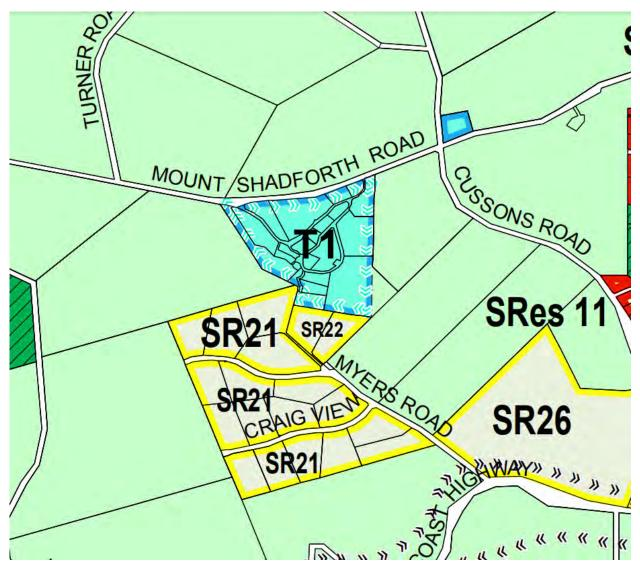


Figure 3 – Town Planning Scheme No. 3 (extract)

(source: DPLH)

3.3 LOCAL PLANNING

The following section provides an overview of the local planning policies which influence the development of T1.

Table 3 – Local Planning framework

DOCUMENT	SUMMARY
Shire of Denmark Local Planning Strategy (2011)	The site is designated as 'Tourist' in the shires adopted Local Planning Strategy (2011). The key objective of relating to tourism as set out in the strategy is: "To encourage ecotourism and facilitate new tourist developments and choices of tourist accommodation types to enhance the Denmark Shire as a destination of choice for visitors."
Denmark Tourism Strategy: Stage 1	The Stage 1 Strategy only aims to provide a preliminary overview of tourism based in the Shire. Stage 2 is yet to be prepared and will allow for the preparation of a fully-fledged tourism strategy which will actively involve the tourism industry and local community.
Policy No. 46: Karri Mia Tourist Zone Design Guidelines	The policy applies to all development proposals for Lot 2 Mount Shadforth Road – which is located within the Karri Mia Tourist Zone (being the land zoned as "Tourist T1" in the Shire of Denmark's Town Planning Scheme No.3 and as identified on the approved Karri Mia Development Plan 09-16-DP(t)). The policy identifies overall design guidelines to ensure a high quality built form that is responsive to local conditions and sustainability principles.

4 LAND USE CONSIDERATIONS

4.1.1 ACCESS

Existing access arrangements will be retained, with appropriate easements proposed to ensure future access to all lots is provided in accordance with the road network identified on the Karri Mia Development Plan 09-16-DP(t), or to the satisfaction of the local and State government.

4.1.2 POWER AND TELECOMUNICATIONS SUPPLY

Reticulated power infrastructure is available and is currently connected to the site.

4.1.3 WATER SUPPLY

The site and surrounding land holdings are connected to a private reticulated water supply.

4.1.4 STORMWATER DRAINAGE

Based on studies undertaken for the site relating to the hydrological and environmental nature, from an urban water management perspective, the site is not considered hydrologically constrained due to the slope, geology, separation to groundwater and lot size. It is considered that drainage can be appropriately managed without any adverse impact on the environment or surrounding land uses.

4.1.5 EFFLUENT DISPOSAL

The site and surrounding land holdings are not connected to a reticulated sewerage service. Future development will require onsite effluent disposal to occur to the satisfaction of the Department of Health and Shire of Denmark.

5 FORMAL PROPOSAL

5.1 SCHEME AMENDMENT

This section provides a summary of the proposed amendment and justification of what the proposed amendment to LPS 3 is intended to achieve and why it is important.

The amendment of special condition (ii) within Tourist Zone No. 1 will allow greater certainty for development of tourist accommodation on the site, facilitating supply of high-quality tourist accommodation in accordance with the Design Guidelines applicable to the site.

PROPOSED AMENDMENT	JUSTIFICATION
Amending Appendix XIII — Schedule of Tourist Zones — Tourist Zone 1 Condition (ii), of the Scheme text by deleting the following wording: "Subdivision of Lot 84 (proposed Lot 2) shall be by way of strata title only."	Significant attempts to obtain investment security to develop tourist accommodation have been unsuccessful, with market feedback identifying future development requiring separate management from the existing strata scheme.
Amending Appendix XIII — Schedule of Tourist Zones — Tourist Zone 1 Condition (ii), of the Scheme text by inserting the following wording:	This amendment will enable the undeveloped portion of the site to be subdivided from Lot 2, enabling it to be located on its own freehold lot.
"Subdivision of Lot 84 (proposed Lot 2) shall be of strata title only, except to create a single freehold lot for the portion of the site containing lots SR19 – SR26 (inclusive) as shown on the Karri Mia Development Plan: 09-16-DP(t), or any minor variation thereto approved by Council."	This will enable the landowner to secure investment to develop additional tourist accommodation via a separate strata scheme.

6 CONCLUSION

This amendment has been prepared by Williams Consulting on behalf of the landowner to support the proposal to amend the provisions within the Shire of Denmark Town Planning Scheme No. 3 (**TPS 3**) relating to Tourist Zone 1 (**T1**).

This amendment seeks a minor change to the scheme text to enable a balance lot to be subdivided and located on a separate freehold title. Further subdivision of the balance lot will occur via strata subdivision.

Importantly, all other provisions of the scheme text and associated policy will continue to apply to the site.

As a result of the above it is respectfully requested that the Shire of Denmark proceed with the statutory processes to support this change to the scheme text.

PLANNING AND DEVELOPMENT ACT 2005 SHIRE OF DENMARK

TOWN PLANNING SCHEME NO.3

AMENDMENT NO.151

The Council of the Shire of Denmark under and by virtue of the powers conferred upon it in that behalf by the *Planning and Development Act 2005*, hereby amends the above Town Planning Scheme by:

1. Amending Appendix XIII – Schedule of Tourist Zones – Tourist Zone 1 Condition (ii), of the Scheme text by deleting the following wording:

"Subdivision of Lot 84 (proposed Lot 2) shall be by way of strata title only."

2. Amending Appendix XIII – Schedule of Tourist Zones – Tourist Zone 1 Condition (ii), of the Scheme text by inserting the following wording:

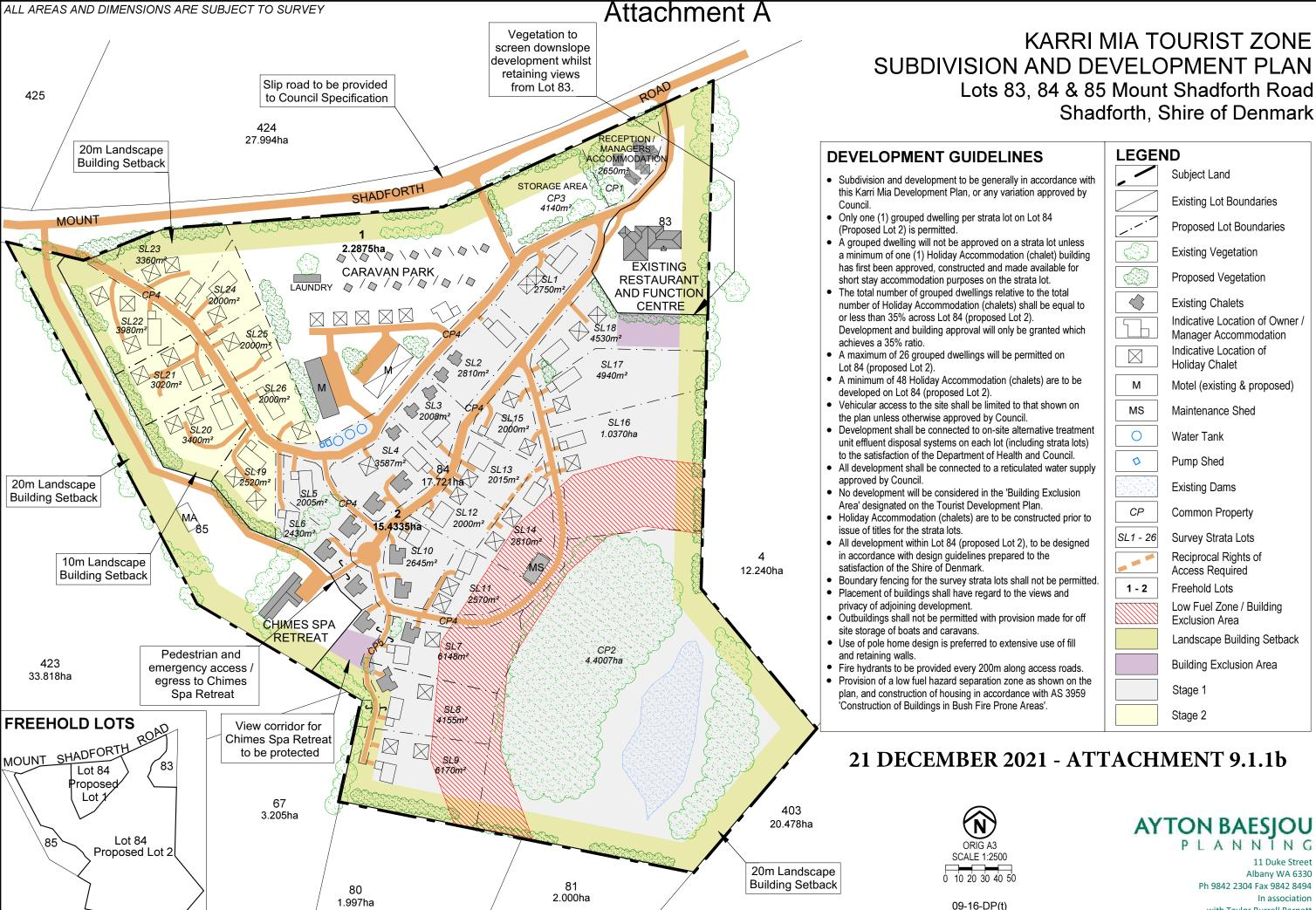
"Subdivision of Lot 2 shall be of strata title only, except to create a single freehold lot for the portion of the site containing lots SR19 – SR26 (inclusive) as shown on the Karri Mia Development Plan: 09-16-DP(t), or any minor variation thereto approved by Council."

PLANNING AND DEVELOPMENT ACT 2005 SHIRE OF DENMARK

TOWN PLANNING SCHEME NO.3

AMENDMENT NO.151

Adoption:	
Adopted by resolution of the Council of the Shire of Denmark at the m day of	eeting of the Council held on the
	Shire President
FINAL APPROVAL	Chief Executive Officer
Adopted for final approval by resolution of the Council of the Shire of Council held on the	e Common Seal of the Shire was
	Shire President
RECOMMENDED/SUBMITTED FOR FINAL APPROVAL	Chief Executive Office
Dele	egated under S.16 of PD Act 2005
FINAL APPROVAL GRANTED	 Date
	Minister for Planning
	 Date



In association with Taylor Burrell Barnett

December 2014