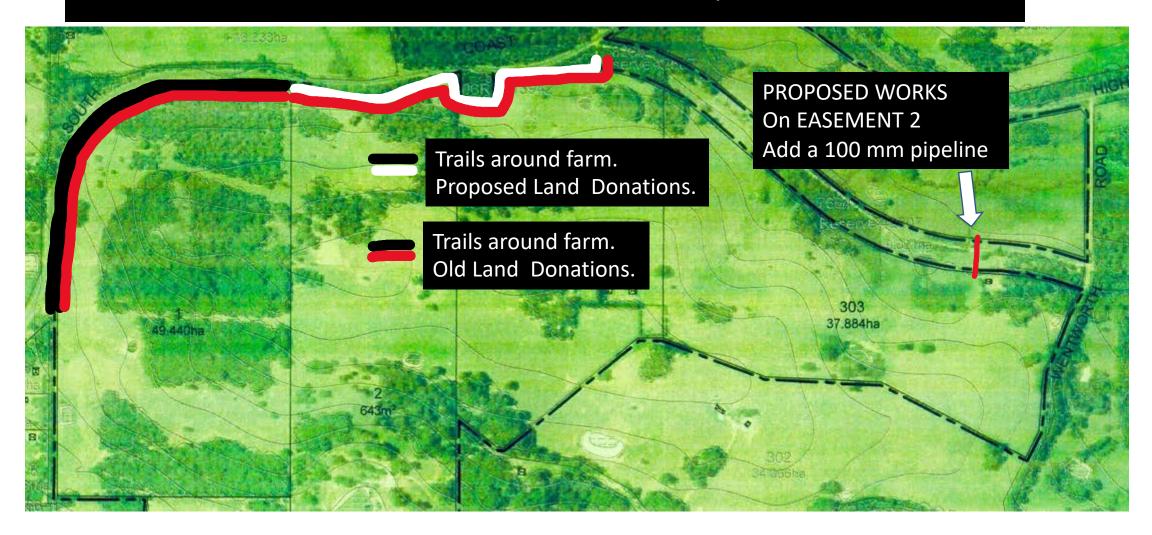


20 July 2021 - Attachment 9.1.1a

## Diagram 2. PROPOSED WORKS ON EXISTING Easement 2 ADD a 100 mm Under Ground Pipeline



## Diagram 3. SURVEY LINES DEPOSITED PLAN 75450

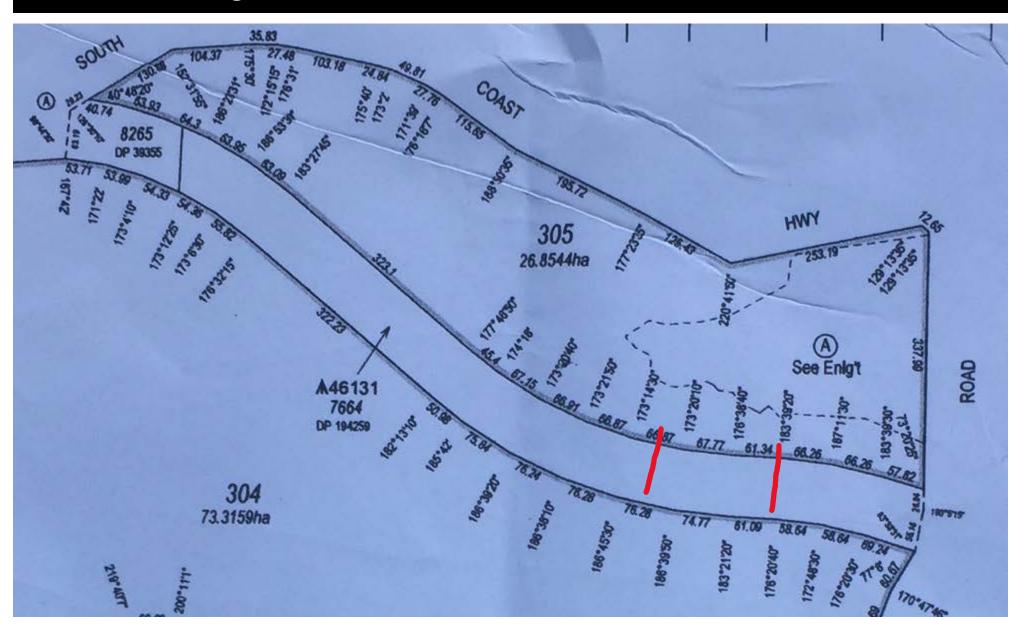


Diagram 4 Fire Fighting Overview

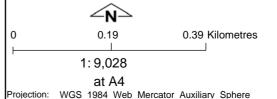




Aerial for Easement over Reserve 42507 for the benefit of Lot 304 & 305

**DPLH BUSINESS USE ONLY** 

20 July 2021 - Attachment 9.1.1b



## Notes:

\* The data that appears on the map may be out of date, not intended to be used at the scale displayed, or subject to license agreements. The map should only be used in matters related to Department of Planning, Lands and Heritage business.

Department of Planning, Lands and Heritage

Cadastre (View 1) Easements (existing)

\* This map is not intended for measurement

Map was produced using DPLH's InQuiry.

08-Apr-2021

Date produced:

Internal Spatial Viewer

